# A CENTURY

10

# POLK COUNTY HISTORY

1859



1959

Columbia River

Oregon

The Valentine State

"Let the record be made of men and things today, lest they pass out of memory tomorrow and are lost. Then perpetuate them not upon wood or stone that crumbles to dust, but upon paper, chronicled in picture and in words that endure forever."

Quoted from Kirkland

# Oregon . . . Green and Beautiful



Scenic view of Oregon's Coastal area along U. S. Highway 101

Oregon has a "rugged" coast line, sandy beaches, heavily timbered ranges, snow capped peaks, broad river valleys, rough drainage basins, lava fields, gigantic geologic faults, and rolling upland plains cut by deep gorges, spread out in changing panoramas in this land of scenic surprises. Rugged masses, but slightly changed from the form of their volcanic origin, stand out in contrast to wide areas with lines softened by erosion.



View of Mt. Hood, highest point in the Cascade Range in Oregon

Oregon is a land divided by great mountain barriers into regions of productive farms and desert wastes; it is a land of crowded habitations and scanty settlements, of lofty eminences and deep depressions, of isolated mountain-hemmed areas and open plains beyond the limit of course, of dense forest undergrowth and park-like stands of timber.



Oregon's deep blue Crater Lake, the gem of the Cascades

The present State, formerly part of a vast area known as the Oregon Country, is bounded on the north by the State of Washington, on the east by the State of Idaho, on the south by the states of Nevada and California and on the west by the Pacific Ocean. Forming the largest part of its northern boundary line, the historic Columbia River gives the State somewhat the shape of a saddle with its pommel near the river's mouth.



View of the Columbia River Gorge is captured on the U. S. Highway 30 Scenic Route

The Snake River, with a rugged gorge deeper than the Grand Canyon of the Colorado, forms more than half of the eastern boundary. These two rivers, with the three hundred miles of coast, make more than two-thirds of Oregon's boundary line.



Squaw Creek Rapids along the Snake River Canyon on the eastern state line

Compliments of DALLAS CITY BAN

HOME OWNED SINCE 1888



## Becomes the Valentine State

he state's extreme length along the 124th meridian 280 miles; its extreme width, between Cape Blanco and the eastern boundary line, is 380 miles. Including 092 square miles of water surface, its total area is 6,699 square miles, making it the ninth largest state the Union. With the exception of the far eastern porton, it lies in the Pacific Time Belt; and it embraces 6 counties.

The lofty and frosty-peaked Cascade Range divides Oregon into two unequal parts. To the east is the broad plains-plateau section; to the west, and comprising about one third of the state's area, lies the more fully developed and more densly populated valley and the coast section. "From Oregon, End of the Trail." Copyright by Oregon State Board of Control.

Oregon 1859 - 1959

Oregon this year celebrates the entennial year of its admission to the union being admitted as the 33rd state on February 14,

n 1775 Captain Bruno Heceta was the first to see the Columbia River which was named by Captain Robert Gray in 1792. Meriwether Lewis and William Clark made the first overland rip to the Oregon Country, spending the winter of 1805-06 on the Oregon Coast.

John Jacob Astor was the first white man to establish a commercial enterprise in the new country. He started a fur trading post in 1811 at what is now Astoria. This post with others consolidated with the Hudson Bay Company in 1821.



News of Statehood, Salem, Oregon, 1859



State Capitol Building, Salem, Oregon, 1959 Photographs Courtesy of Oregon State Highway Commission.

A treaty setting the international boundry at the 49th parallel was signed between England and the United States in 1846 after becoming a major issue in the presidential election.

It was not until 1840 that thousands of immigrants began to come along the famous Oregon Trail blazed by Lewis and Clark.

In August 1848 the Territory of Oregon was created with General Joseph Lane as governor in the capitol of Oregon City. The capitol was moved from Oregon City to Salem where it has remained except for a brief location in Corvallis. Washington Territory was cut away from Oregon in 1853 and Oregon was admitted as a state with its present boundaries.



Photo of mural which depicts Captain Robert Gray when he discovered the Columbia River of the West in the year 1792.


Compliments of Tony's Place, Dallas, Oregon

# Polk County 1845-1959

Polk County, named after President James K. Polk, created from the original Yamhill District on December 22, 1845. The original county area included all the territory west of the Willamette River to the Pacific Ocean and south from Yamhill County to the California border.

In 1847 Benton County was taken out of the southern part and in 1893 Lincoln County was formed in the western area leaving Polk County with its present area of 708 square miles.

The County Seat was established at Cynthian, also known as Cynthia Ann, which is now known as North Dallas. In 1850 a two-story court house was built at a cost of \$755.50. The town's name was officially changed to Dallas in 1852, in honor of United States' Vice President Dallas. Due to lack of water at its original site the town moved across the Rickreall River to the present site in 1856.



Marker at site of first Polk County Court House, built in 1850 at what is known today as North Dallas Junction. It was erected by the Daughters of the American Revolution.



Polk County Court House built in 1859 at site of the present court house. This building was accepted on February 15, 1860, at a cost of \$7,400. This building was destroyed by fire on June 10, 1898.



Present day court house under construction in 1899-1900. Completed June, 1900 at a cost of \$30,782. Native sandstone blocks from local quarry were used in construction and this quarry is still in operation today by the Oregon-Portland Cement Company.




Polk County Court House, Dallas, Oregon, 1959.

Compliments of Polk County Court Office

# A Century of Progress



Historic Polk County Jail, 1857-1927, was the second building to be built for the county. It was located on the site of the present city hall. It was built as the first public building in the newly laid out townsite in 1857, two years before the court house was built in the square in 1859. When the present jail was built in 1928 behind the court house, the old jail remained empty from that year until 1936 when it was torn down to make room for the present city hall.



Court House Square in the 1880's and the farm equipment of the period.



A. L. FLIFLET, Distributor
UNION OIL PRODUCTS

MAyfair 3-3176

DALLAS, OREGON



Present County Jail, built in 1928, showing sheriff's patrol boat used in river rescue and searching work.





Main Street, Dallas, Oregon about 1900-1910




LONG'S
GROCERY
&
MARKET
501 MAIN

DALLAS, OREGON

MAyfair 3-2321

# Polk County Agriculture A \$12,000,000 INDUSTRY



Polk County Grain Crops comprise 64,000 acres of farm land and produce an annual income well in excess of two million dollars.

The agriculture industry of Polk County, which is located in the center of the Willamette Valley, is a greatly diversified enterprise. The industry is divided into the following farming segments: livestock, horticultural crops, field crops, farm forestry and miscellaneous crops. The agricultural income for 1958 was approximately \$12,000,000.

The total land area in Polk County is 472,960 acres. Farming comprises about one-half of the total acreage of the county; that is, 237,321 acres. There are 1,605 farms which average about 150 acres. The total population of the county is 25,000. The average rainfall for the year is 46.90 inches. The soils vary from sandy loam on the river bottom to thin soils on some of the hills.



Grain farming in the early 1900's using 27 head of horses.

### POLK COUNTY FARMERS' CO-OP

Polk County Farmers' Co-Op started in 1932 with a membership of perhaps a dozen farmers. In 27 years the membership has increased to 713 farmers.



### 1959 GOAL \$1,000,000

The Co-Op's motto is "Service to the farmers of Polk County" and because of this fine service the Co-Op grossed almost a million dollars in 1958. The Co-Op is owned by the farmers and is a non-profit organization Every member is interested in the future prosperity of the agricultural industry in beautiful Polk County.



# Livestock Production \$4,000,000 Annually




Sheep farming in Polk County produces an annual income in excess of three-quarters of a million dollars and numbers 30,000 head.





Mr. and Mrs. William Riddell, early Polk County pioneers and parents of Eldon Riddell, imported first Romney sheep from New Zealand. They are also breeders of quality registered Southdown and Suffolk sheep. In 1957 Riddell was livestockman of the year and has 800 sheep.



Romney Sheep, an import from New Zealand by Riddell Farms.



Dairy cattle lead all other livestock in the county with an annual income in excess of two million dollars, with a stock of 11,200 head.



Beef cattle number 5,300 head and bring the county an income yearly of a quarter million.

SPACEMAN DARIGOLD
AIRY PRODUCTS



Livestock plays a very important part in the agriculture industry of Polk County. The county is divided into valley floor land and hill regions with ample opportunity for various types of livestock. The trend is to increase livestock production in the future for the prosperity of the county. The gross income from livestock is 38 percent of the total agriculture income.

IS THE DRINK



Aerial photo of plant area and buildings of Blue Lake Packers Inc., West Salem, Oregon, one of the largest packers of hori culture products on the west coast.

# Horticulture . . . \$3,500,000 Annually



NATIONAL RECORD CROP

Stanley and Anthony Eisele were crowned as National Strawberry Growers in 1958. They averaged 9.64 tons per acre on a patch of 4.35 acres of Siletz berries. Their farm is located at Buell

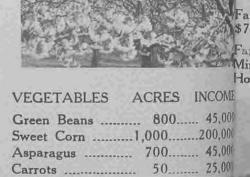
SMALL FRUITS	ACRES	INCOME
Strawberries	600	475,000
Boysenberries	175	110,000
Raspberries	160	95,000
Blackberries	60	85,000
Gooseberries	100	40,000
and and	-	

TOTAL 1,095 \$805,000

Polk County horticultural products accounted for 31 percent of the agricultural income.

TREE FRUITS	ACRES	INCOME
Prunes	.1,600	462,000
Sweet Cherries	.2,900	900,000
Walnuts	. 800	180,000
Filberts	500	32,000
Apples	. 350	25,000
Sour Cherries	. 275	84,000
Peaches	260	100,000
Pears	200	110,000

TOTAL 9.885 1,893,000



2.550



ROSENBERG BROS. OF OREGON 915 JEFFERSON STREET

Packers of Oregon Horticulture Products



TOTAL

CARL MAY OIL CO WASHINGTON STREET PHONE MAyfair 3-4646 DALLAS, OREGO

**VOTH AGENCY 606 MILL STREET** 

PHONE MAyfair 3-2218 DALLAS, OREGON



GRAIN CI	ROPS	ACRES	INCOME
A STATE OF THE PARTY OF THE PAR		25,000	900,000
Wheat		14,000	650,000
		12,000	430,000
Hay		13,000	240,000
ti.	TOTAL	64,000	2,220,000



Grain, hay and seed crops grossed \$2,976,000 for Polk County in 1958. The acreage for grain and hay comprise 64,000 and seed crops comprise 27,600 acres

### Field Crops - Annual Gross 4,000,000

SEED CROPS A	ACRES	INCOME
Vetches	15,000	.360,000
Common Ryegrass	3,500	.126,000
Austrian Peas	5,000	. 90,000
Crimson Clover	1,800	. 54,000
Fescues	700	. 46,000
English Ryegrass	600	36,000
Red Clover	800	. 24,000
Other Seed Crops	200	20,000
TOTAL	27,600	\$756,000

Farm Forestry and Miscellaneous crops account for \$747,000.00 of the gross and comprise 50,960 acres.

V 1			
	Forestry	50,000	300,000
Mint		550	297,000
Hops		410	150,000



"Growing With Polk County"



Photo taken in 1891 of threshing equipment and crew of Frank Kliever, Polk County, Oregon


COMPLIMENTS OF

Hank Kliever Floor Covering, Dallas, Oregon

# Progressive Lumbering

Lumbering has been one of Polk County's major industries for almost a century. The earliest cuttings were to open clearings for farms and for the homesteader's own building needs. Commercial logging followed as the region grew, first in a small way but increasing year by year as local and other markets developed. In the early 1900's the vast forest areas seemed inexhaustible to the logging operators and their methods were based on the principle of "cut and get out." The woods resounded to the axes and hand saws of thousands of loggers and the crash of fallen trees. Logs were dragged to the water's edge by oxen teams and later by donkey steam engines.

These extensive operations left great barren stretches where the growth had been sheared away and the industry had to turn to scientific "tree farm" operations Today only ripe timber is being harvested and re-seeding and fire control methods are enforced to insure future generations a prosperous timber industry.



FRIESEN CORE COMPANY
DALLAS, OREGON

### YORK SAW WORKS ALL TYPES SAWS REPAIRED

BAND, CIRCULAR and GANG SAWS
PICK-UP AND DELIVERY ON CONTRACT
EMpire 2-7971 958 EDGEWATER NW
WEST SALEM, OREGON

In the 1890's Robert Suitor built a sawmill where the present city park is located. Dams were built on the creek and were used to float logs to the mill.

Several years later Suitor took the Thurston brothers as partners in the mill. George Johnston purchased the mill and later sold it to the C. K. Spaulding Logging Company who later discontinued the mill.



Photo taken about 1900 of Thurston Sawmill crew and part of lumber yard located on the LaCreole Creek in Dallas, Oregon. Logs were floated down stream from woods to mill. This mill was the predecessor of Willamette Valley Lumber Company.



Aerial view of LaCreole Lumber Mill and Yard Dallas, Oregon

MANUFACTURERS
AND WHOLESALERS
OF WEST COAST
TIMBER
PRODUCTS



# Industry of Polk County



Loaded log trains on their way to mill of Willamette Valley Lumber Company



Photo taken about 1912 showing mill pond and Southern Pacific roundhouse at the Willamette Valley Lumber Company, Dallas, Oregon.

### WILLAMETTE VALLEY LUMBER COMPANY

Today's Willamette Valley Lumber Company was started by Louis Gerlinger who purchased enough timber from 1903 to 1906 to support a mill in Dallas for many years to come. In 1906 the company purchased a small existing mill. George Gerlinger managed the logging operations.

Today the Willamette Valley Lumber Company is much more than merely a sawmill, for it now produces in addition to 75 million board feet of lumber, 80 million feet of plywood and material for 5,000 tons of paper each year.

The lumber products are shipped all over the United States and to many foreign countries. The employment is approximately 400 men.

The mill has been hit by fires several times over the years. The first one being 1919 and again in 1924 and 1926. The worst fire in the city history destroyed the mill in 1940, with a total loss of over a million dollars.




WILLAMETTE VALLEY LUMBER COMPANY

ESTABLISHED 1904

DALLAS, OREGON







Monmouth, Oregon

Independence, Oregon

Falls City, Oregon

# The churches of Polk County play a vital role in the family and community life of every city and town in the entire county. In addition to serving the spiritual need of the area, they also support a great many worthy civic activities. Most religious denominations are represented in Polk County and some of the churches in the small towns that were built before the turn of the century are still in active use today. Some of these churches are the only landmarks left to mark the towns of days gone by.

### LORD'S

Our Nather which art in heaven. Mallowed be thy name. Thy kingdom come. Thy will be done in earth, as it is in heaven.

Give us this day

Give us this day our daily bread, And forgive-

### PRAYER

us our debts as we forgive our debtors.

And lead us not into temptation, but deliver us from evil. Hor Thine is the kingdom,

and the power, and the glory for ever. Amen.

# Polk County Churches



BOLLMAN FUNERAL HOME Dallas, Oregon

BOLLMAN FUNERAL HOME

Established in 1890
227 MAIN MAyfair 3-3286
DALLAS, OREGON



Dallas, Oregon

Do Graff FINE CHURCH FURNITURE



DALLAS, OREGON SINCE 1948



MANUFACTURERS OF FINE CHURCH FURNITURE— PRODUCING 20,000 LINEAL FEET OF CHURCH SEATING PER YEAR



Independence, Oregon



Dallas, Oregon



West Salem, Oregon



MAUSOLEUM Restlawn Memory Gardens Dallas-Salem Highway



Sacred Gardens of Eternal Beauty



Valsetz, Oregon

### Serves Most Denominations



Dallas, Oregon

"Say It With Flowers" From

DALLAS FLORAL

Flowers for all Occasions.

Charles and Leona Wilson

**610 BIRCH STREET** 

PHONE MAyfair 3-3256

Over forty years in one location





Photo of Four Square Church, Salem, Oregon Furniture manufactured by EDIGER'S, Dallas, Oregon



10 YEARS EXPERIENCE "Anywhere in the United States"







Central High School Independence & Monmouth

Junior High School Dallas, Oregon

Salem Academy West Salem, Oregon

# 100 Years of Public School



Photo of LaCreole Academy the early pioneer center of education in Polk County in 1856



DISTRIBUTOR SHELL OIL PRODUCTS PHONE MAyfair 3-2117 1012 UGLOW AVE.

O. C. "PETE" PETERS "YOU CAN RELY ON OUR SERVICE"



One of the first schools in Polk County was built by Col. Cornelius Gilliam near Dallas in 1845. The same year J. E. Lyle opened a school in the home of a Mr. Ford. In 1846 J. E. Lyle founded the Jefferson Institute east of Dallas and it was the center of education until the LaCreole Academy opened in 1856.

The founders of LaCreole Academy donated land and sold lots for its financial success. The academy was laid out on the site of the present Junior High School on July 13, 1855. In 1900 the Academy was united with the Lafayette Seminary and was called Dallas College and LaCreole Academy.

The first public grade school was built in 1882 on the west side of Main Street. In 1911 a High School was built on the east side of Main Street and in 1914 the Dallas College consolidated with the high school because of financial reas-

In 1924 a new high school was built to accommodate the increase in students. It is being used as the present Junior High School.

> J. A. INGLIS MOTOR COMPANY

MERCURY - FORD SALES & SERVICE

Authorized A.A.A. Service

**401 JEFFERSON** 

MAyfair 3-2331

DALLAS, OREGON







Elementary School Independence, Oregon

Lyle Elementary School Dallas, Oregon

Whitworth Elementary School Dallas, Oregon

# Education in Polk County

In 1935 a new grade school building was built, Sarah Morrison Elementary. The present Dallas City School System consists of the following schools:

Senior High School	1953
Junior High School	1924
Lyle Elementary	1954
Sarah Morrison Elementary	1935
Whitworth Elementary	1957

In 1956 St. Phillip's Kindergarten was opened in Dallas,



Class of 1909-10, North Dallas Public School



STAFRIN'S
REXALL DRUGS
SINCE 1900

MAIN & COURT STREETS

PHONE MAyfair 3-2156

DALLAS, OREGON



Stafrin's Drugs, Dallas, Oregon, about 1900



You'll Be Pleased With The

Large Selection of Top Quality

Stock

"TO SERVE YOU BETTER"
701 UGLOW AVENUE

Shop at Woody's New Market Dallas, Oregon

# HELMICK HOUSE

Site of original log cabin built 113 years ago on land claim.



Helmick House at the site of original home is 75 years old.

# Pioneer and Modern

The early day pioneer homes shown here are only a few of the many through. out the entire Polk County that are in use today and stand as a remembrance honoring the farseeing pioneers of a 100 years ago, who built this county from a wilderness of land claims and homesteads to the modern cities and towns of present day homesites. The style of architecture over the years has brought about many changes in home design, but early homes are still and shall always be a landmark for memories of days gone by.



Replica of first brick house in Polk County, George Gay home, about 1843.



Brunk's Corner site of this house, dates from 1849.

# HOME COMFORT HEATING and INSULATING CO.



601½ MILL STREET

PHONE MAyfair 3-4109

DALLAS, OREGON

Arnold Dalke, Owner



Log cabin built 115 years ago (1844) is the framework of this remodeled home today.



Compliments of
STANDARD SUPPLY
COMPANY
PHONE MAyfair 3-2127
300 MILLER AVENUE
DALLAS, OREGON



Lucas R. Nazarenus

# Homes of Polk County


Present day residential home construction favors the suburban areas of the county, rather than the city home of yesteryear. One of the reasons for this move has been that modern architecture of residential construction favors the ranch type home and requires considerable more footage for proper planning. These photos show the general idea of modern Polk County homes of today. The City of Dallas within the city limits produced a quarter million dollars in home construction the past year, but the majority of the residential work was outside the city boundary.



"Homestead" 1959 style in the hills above West Salem, Oregon







Suburban area ranch type homes, Polk County, Oregon, 1959







Dalton Furniture Store in the early days, established 1905, Dallas, Oregon



GLENN ETTER

FLOOR

COVERING

PHONE

MAyfair 3-2412

DALLAS

OREGON





PLUMBING

AND

HEATING

**516 MAIN STREET** 

Phone MAyfair 3-2549

DALLAS, OREGON







Dallas, Oregon



Helmick State Park is located on the Luckiamute River about five miles south of Monmouth. Originally it was a camping ground for the Indians.

### Independence, Oregon

Helmick State Park has the distinction of being the first park area deeded to the State of Oregon. Mrs. Henry (Sarah) Helmick deeded 5.16 acres, James and Amanda Helmick 0.30 on February 14, 1922. The park was dedicated on September 14, 1924.

After World War II the following additions were made: The Marlman Tract of 9.95 acres, Albert Tedrow Farm 14 acres, for a total of 29.41 acres. The Helmick House near the park is 75 years old.

Monmouth, Oregon

Henry and Sarah Helmick arrived in Oregon in the fall of 1845, built the first grist mill in Salem early in 1846 and in the Other fall of 1846 took out two Donation Land Claims for 640 Thacres and eventually owned 1, no 300 acres.

They built a log cabin and ail lived in it for nine years. They had two sons, James and Lewis lived who built the Parker Ware mit house in 1889. Mr. Helmick and died in 1877 and his wife died in 1924 at the age of 101.

# State and City Parks



#### CUSTOM SLAUGHTERING

Cutting and Curing Meat for Lockers and Freezers

616 MILL STREET PHONE MAyfair 3-2479

DALLAS, OREGON



### DE WITT'S FOODLINER

North Dallas on Salem Road Open 9 a.m. to 9 p.m. Daily Sunday 9 a.m. to 7 p.m.

DALLAS, OREGON



# DAIRY MAID

'Newest Thing in Town'

Char-Glo Burger Cony Island Hot Dogs


DALLAS, OREGON



### FORREST CORRIDOR

The Van Duzer Forest Corridor starts about four miles west of Grande Ronde, is nine miles long and is seven miles east of Otis. It contains 1507.23 acres.

This Corridor is along the Salmon River Highway as one crosses the Coast Range Mountains. Originally this was an Indian trail, later a pioneer trail, a military trail and now a modern road.



Wallace Park, West Salem, Ore.



Falls City, Oregon



Holman State Park is four miles west of Salem along the south slope of the Eola Hills. The park was deeded April 17, 1922, from part of William Duran's Donation Land Claim.



The park is 1,517 feet along the highway and is 298.8 feet wide and is 8.62 acres. The park is noted for its popular roadside spring, which furnished drinking water many years before it became a park.

# Your Recreation and Enjoyment



#### HARRY'S AUTO SERVICE

"Expert Auto Repair" 6231/2 WASHINGTON PHONE MAyfair 3-3963 DALLAS, OREGON



### HAYES' CAFETERIA

Willamette Valley Lumber Co. "Complete Catering Service Anywhere-Anytime" DALLAS, OREGON



### DALLAS MUSIC

"We Sell The Best"

**622 COURT STREET** PHONE MAyfair 3-4770 DALLAS, OREGON

# Polk County Recreation Activities Offer



S A L E M SKATELAND ROLLER RINK

> Recreational Enjoyment For The Entire Family

Afternoon
And Evening Schedules

Bring the Youngsters to "KIDDIELAND"

Merry-Go-Rounds Airplane Rides (Party Rates Available)

650 SEVENTH STREET

PHONE EMpire 2-9028 WEST SALEM, OREGON



Sporting and recreation activities throughout Polk County offers one a large selection as shown on these pages.

Hunting is plentiful in the entire county and particularly in the mountain regions. The various streams throughout the county offer good fishing.

The Willamette River which borders the county offers a large variety of water sports such as boating, water skiing, swimming and fishing.


DALLAS
GRAND OPENING
SAT MARCH 14
WELGOME

Fun and recreation for the entire family Dallas-Salem Highway Dallas, Oregon



Aerial view of Club House and section of Fairways.







Located on Dallas-Salem Highway



Shop Foster's for Your Sports at Recreation Equipment
Wholesale and Retail
422 MAIN STREET
MAyfair 3-3537
DALLAS, OREGON

# A Variety of Sports - Fishing, Hunting -




Water sports on the Willamette River offers wonderful recreational activity



The many rivers and streams throughout the county provide excellent sporting for the fisherman.



"B O A T S"
Cruisers - Fishing - Runabouts
Mercury Outboards
280 Wallace Rd. N.W.
Phone EMpire 2-2476
S A L E M, O R E G O N



WESTERN AUTO

ASSOCIATE STORE

John Radke and Son Owners

**629 COURT STREET** 

PHONE MAyfair 3-4776

DALLAS, OREGON





on the Dallas-Salem Highway Dallas, Oregon

### PIONEERED IN POLK COUNTY...



# FERINGER TOWMOTOR THE ONE-MAN-GANG





MATERIAL CARRIERS with capacities up to 30 tons

tur

### NOW SERVING WORLD-WIDE INDUSTRY!

Another famous Polk County "pioneer" ... the Gerlinger Carrier Company of Dallas ... has earned a place among the leaders of industry. Many significant advances in fork lift trucks and carriers have come out of the Gerlinger plant, where the world's first "Straddle" Carrier was built 40 years ago.

Currently in every industry . . . in big and little factories, mills and warehouses . . . Gerlinger mass-handling is helping to coordi-

nate all management functions for greater efficiency and profit.

Today, the Gerlinger Carrier Company is a wholly-owned subsidiary of Towmotor Corporation, Cleveland, Ohio. Together they are supplying users of lift trucks and carriers with a range of load capacities from 1500 to 60,000 pounds... supplementing each other to better serve the needs of industry throughout the world.

TOWMOTOR

-GERLINGER\*

2 great names

in Materials Handling now linked together to serve you better than ever!

\*\* GERLINGER CARRIER COMPANY, DALLAS, OREGON is a subsidiary of Townstor Corporation

Dallas, Oregon . . . Polk County Seat

CYNTHIA ANN
Forerunner of Dallas, Oregon

Originally Dallas was named Cynthia Ann for Mrs. Jesse Applegate, wife of the trail-maker, but this was later shortened to Cynthian. Other sources claim that Mrs. Thomas J. Lovelady was given the honor of naming the new town and she named it after her home town of Cynthiana, Kentucky.

A court house was built in 1851. The town had a boarding house and a store owned by W. C. Brown. Due to the lack of water the town was moved across the LaCreole River. The name was changed officially on August 2, 1852 in honor of Vice President George M. Dallas.



Inside view of The Garden Spot, an ultra modern cocktail lounge and dining room. The lounge is open daily from 4 p.m. to 2:30 a.m. and live music is featured every Saturday night.



Rear entrance to The Garden Spot Cocktail Lounge and Dining Room



The Blue Garden is the largest and most fashionable restaurant in Dallas, located in the heart of the city accross from the historic court house square. Originally it was a confectionary, founded in 1920 by Wiley Gardner and Charles Bilyeu, who derived its name by holding a contest.

After changing ownership several times it was finally purchased in 1938 by William "Bill" Sanders and his wife Elsie, who converted it into Dallas' first restaurant and cocktail lounge. It steadily grew in size from a seating capacity of 24 in 1938 to the present capacity of over 200. The fulfillment of a dream was realized when Bill and Elsie completely remodeled the restaurant in 1955. They added an ultra modern cocktail lounge, dining room and dancing facilities.

Bill Sanders passed away in 1958 and left ownership and operation of the restaurant to his family, Elsie Sanders, and three sons, Jack, Keith and Bill, Future plans include further expansion with a complete banquet room and remodeling of the main dining area which will provide quieter atmosphere and more comfortable family dining.



Inside view of The Blue Garden Restaurant Operates daily from 6 a.m. to 2:30 a.m.

# Pioneer Dallas Merchants

The first store in Dallas was built by Thomas B. Riggs, Sr., on the southwest corner of Main and Oak streets, where Crider's parking lot is located today. Riggs also built the first hotel on the southwest corner of Mill and Main where Salem Title Company is located today. W. C. Brown and Lucien Heath moved their store from Cynthia Ann to Dallas, and it was the second store in Dallas.

Joe Vonax started the first furniture store where the former Irish-Warner Grocery Store was located on Main Street.

The Cohen brothers started the first slaughter house and also had a meat market on Main Street. Henry Winsett opened the first shoe shop. Hy Ogden opened the first blacksmith shop.

The first drug store was founded by Dr. J. W. Boyle and Dr. J. Sites, now known as Haas Drugs.



Hardware Department



Grocery Department

### CRIDER HISTORY IN FOUR GENERATIONS

### Grandfather, A. S. Crider

The grandfather of the present owner of Crider's Department Store was A. S. Crider who came to Dallas in the 1850's and established a shop as a bootmaker.

### Father, J. W. Crider

The founder of the present store was J. W. Crider who expanded his father's boot shop into a department store.

### Son, C. L. Crider

The son, C. L. Crider continued the present store which has expanded into a large one-stop shopping center. Crider stores have been established in Toledo, Monmouth and Sheridan.

### Grandson, Jack Crider

Jack Crider is the son of C. L. Crider and is helping his father operate the store in Dallas. The Crider family during the past 109 years, has helped Polk County grow and progress.



Furniture Department



Crider's Department Store, Dallas, Oregon

# Pioneer Dallas Industry



Martin & Sanders Wagon Shop, Court St., Dallas, Ore.



Wagner Brothers Blacksmith Shop-1900

Early Dallas industries were very much different than they are today. Ira P. Smith was the first wagon maker located on Church Street. T. M. Thompson had the first saddle and harness shop where Guy's Hardware is now located.

John Waymire operated the first grist mill. He dug the old mill race which is now covered over. It started above Washington Street, down Oak Street, along Crider's store, under Guy's Hardware and down to the old foundry which later became the Dallas Machine and Locomotive Works. Today it is known as the Gerlinger Carrier Company, a division of Towmotor Corporation, Cleveland, Ohio.

In 1863 a Mr. Dane founded and operated the tannery which is known today as the Muir & McDonald Co. It is one of the oldest business concerns in Dallas.

On November 28, 1891 the Wallas Wollen Manufacturing Co., was incorporated and was located near the present site of the Junior High School.



Father of Hollis Smith October 1887

### HOLLIS S. SMITH

"32 Years of Quality Service"

226 MAIN STREET

PHONE MAyfair 3-3326

DALLAS, OREGON









Savery's Drug Store (1924-1943) now Haas Drugs (1943-1959) Founded as first drug store in Dallas



Dallas Ambulance Service



Dallas City Hall 1936-1959



Civil Defense Rescue Truck



Dallas Fire Department

### TOWN HALL

A town hall was built in 1887 at a cost of \$2200. The "Opera House" was on the second floor. The original county jail was torn down and the present city hall built on the same location for over \$45,000 in '36.



Dallas Police Department

# The City Government and Public

### DALLAS CITY GOVERNMENT

Dallas voted for a trustee-type government on November 2, 1874. In 1891 the legislature granted the city a charter and the city changed to a mayorcouncil-type of government.

### FIRE DEPARTMENT

Dallas obtained its first hand fire engine on November 10, 1883, a hook and ladder truck and hose cart in 1894. Today the fire department has three pumpers, two salvage units, one trailer pumper, two rural fire trucks, two fire trucks stationed at Rickreall and one fire truck stationed at Falls City.

In May, 1958 the city purchased a rescue truck for \$11,600 which is also operated by the fire department.

### AMBULANCE

The city purchased its first ambulance in 1935. The present ambulance is a 1956 model and is operated by the fire department,

### WATER

H. V. Gates completed the Dallas Water System on May 26, 1904 and operated it as a private enterprise for 27 years. On November 1, 1931 the city purchased the water system for \$120,000. In 1950 the city built an additional 3,000,000 gallon reservoir which serves 2,300 homes today. In November, 1958 the people voted \$295,000 for construction of a dam on the Rickreall River so that the city will have sufficient water always. The dam will be 60 feet high and will hold back about 110 acres of water.



SECURITY — SERVICE — SAVINGS
PHONE MAyfair 3-2226

603 COURT STREET DALLAS, OREGON



"SHOP THE REST—THEN BUY THE BEST" DA 312 MAPLE STREET PHONE MAyfair 3-2720 PR DALLAS, OREGON



City Public Library, 1912-1959




Newspaper Office, 1868-1959



U. S. Post Office, Dallas

### POST OFFICE

Cornelius Gilliam was appointed the first postmaster in Cynthia Ann but died before his appointment arrived. The post office has been located in many places in Dallas. The present post office at 609 Oak Street was built in 1955.



Pacific Power and Light Co.



Pacific Telephone & Telegraph

# Service Departments of Dallas, Oregon

### **NEWSPAPER**

J. H. Upton started the first newspaper in Dallas in 1868 and called it the Polk County Signal. Later it was named the Republican and on December 2, 1873 became the Itemizer. In 1889 the Observer came to Dallas from Monmouth and was purchased in 1924 by Earle Richardson. He consolidated the two papers in 1927 and it is now the Polk County Itemizer-Observer.

### PUBLIC LIBRARY

Originally the Dallas City Library was housed in the firemen's room in the old city hall until 1908. Four years later the city applied for and received aid from the Carnegie Library Fund making it possible to build the present library in 1912 for \$10,000.

### ELECTRICITY

In 1889 D. J. Riley started the first electric plant at the east end of Mill Street, using power from the mill race. Six years later a new plant was purchased and moved to Suitor's Mill. The city later purchased the plant then sold it to the Mountain States Power Co. The Pacific Power & Light Company purchased the present plant in 1954.

### TELEPHONE

The Oregon Telephone and Telegraph Company installed the original phone service in Dallas on September 5, 1892. Three other companies operated the telephone system before the present Pacific Telephone & Telegraph Company purchased it in June 1930. The dial service was installed in May 1948 and serves 2411 customers.



PRIVATE DINING ROOM—ANYTIME, ANY DAY

Mat and Rose Williams, Owners



615 MILL STREET DALLAS, OREGON



John A. Brown
601 COURT STREET
PHONE MAyfair 3-2676
DALLAS, OREGON



613 COURT STREET PHONE MAYfair 3-2603 DALLAS, OREGON



FAIRVIEW HARDWARE
Paint - Tools - Appliances
819 Fairview Ave. MA 3-3439
DALLAS, OREGON

SHOP IN REAK.

DALLAS ELECTRIC

MUREL SNYDER MAD



appliance and Electrical Repair

**403 ASH STREET** 

DALLAS, OREGON



O. K. RUBBER WELDERS Tires Recapped and Repaired 700 WASHINGTON STREET PHONE MAyfair 3-2558 DALLAS, OREGON The Turn of



Pioneer Merchant of Dallas,



Oregon's Governor Mark Hatfield throws the switch increasing Radio Station K.P.L.K.'s power to 1000 watts on it's fourth anniversary.





GILMORE'S AUTO REPAIR
Complete Automotive Service
Oakdale Road MAyfair 3-3496
DALLAS, OREGON



Luncheon celebrating Radio Station K.P.L.K.'s increased voltage held at the Plantation on Dallas-Salem High-



Specialists in Cleanliness
Since 1919
512 Washington MAyfair 3-3276

DALLAS,

OREGON

# A Century



416 East Salem Road, MAyfair 3-2201 14 Miles West of Salem, Oregon Charles and Ada Weideman, Owners Commercial Rates



LANIG'S "RICHFIELD" SERVICE North Dallas Junction MAyfair 3-4270 DALLAS, OREGON



Main Street, Dallas, Oregon, 1900



DALLAS LUMBER & SUPPLY CO. "Everything for Building" 317 Jefferson Street MAyfair 3-2341



Main and Court Street, Dallas, Oregon, 1902



HARDER REAL ESTATE
Serving Polk County for 20 years
Farms, Homes, Businesses, Trades
North Dallas, Oregon, MAyfair 3-2437



M c C A F F E R Y 'S MACHINE & MFG. COMPANY 4 Ellendale Ave. MAyfair 3-2176 DALLAS, OREGON



A D O L F'S E L E C T R I C
331 Main Street MAyfair 3-3255
DALLAS, OREGON



J. C. TRACY and COMPANY Canners and Packers of Fruits and Vegetables DALLAS, OREGON

# Smithfield - 1847-1959

Smithfield is located five miles north of Dallas and originally was located on the same narrow gauge railroad as Polk Station. The Smithfield post office was opened on July 28, 1893, with Ira Kimball as the postmaster. It was closed before the close of the century. Absolom Smith obtained a Donation Land Claim in 1847.



This entire family were all born and raised on the Absolom Smith Farm in the early days.

Today the Smith Farm consists of 1177 acres. There is an old Indian battle field and burial ground on the farm. At one time there were two warehouses, a store, train depot and post office. Today there is a small elevator, old farm house and a number of old buildings at Smithfield and a new home on the Smith Farm about a mile south of Smithfield.

## Polk Station



LEE'S AUTO SERVICE
"Mobilgas"
Washington & Church Streets
DALLAS, OREGON



PARK ROW GROCERY 803 Academy Street DALLAS, OREGON



A, T. HILDEBRAND
Real Estate Broker
606 Court MA 3-3398
DALLAS, OREGON



Polk Station is about three miles northeast of Dallas on a gravel road. In the 1880's Polk Station was used as a station on the Oregon Railway narrow gauge line. Polk Station did not become a post office until April 12, 1899. Peter R. Graber was the first postmaster. It was closed on February 15, 1902. At present there is no station or railroad at Polk Station. There used to be a school house at Polk Station but it was remodeled and is used today for a home.



609 Mill Street Phone MAyfair 3-2627 DALLAS, OREGON



WALL BROS.
BARBER SHOP
It Pays to be Well Groomed
516 Mill Dallas, Oregon



"Serving Dallas"

"47 Years in Business"

1000 Ellis Street MA 3-3226

DALLAS, OREGON



SMITH MONUMENTS
Memorials—Engravings
812 Academy MA 3-3431
DALLAS, OREGON



420 Main Street MAyfair 3-3327 DALLAS, OREGON

### Ellendale - 1844



Original pioneer house built in the early days for mill workers at Ellendale.



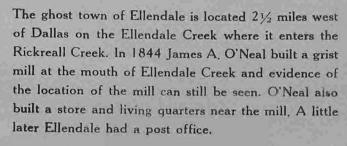
Site of grist mill built in 1844 at junction of Ellendale and Rickreall creeks. Evidence of mill can be seen today.



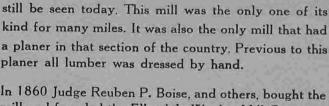
Remodeled pioneer house of early Ellendale still in use today at its original site.



Representative for ALLSTATE INSURANCE 605 Mill St. MA 3-3107 DALLAS, OREGON



At this time Ellendale was older and larger than the then existing town of Cynthia Ann. In 1854 Ezra Hallock and Luther Tuthill built a dam and a sawmill a mile above the flour mill and evidence of the dam can planer all lumber was dressed by hand.

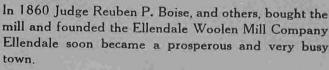




Main and Washington PHONE MAyfair 3-4220 DALLAS, OREGON



C. J. PATTERSON, Owner **612 WASHINGTON STREET** PHONE MAyfair 3-3356 DALLAS, OREGON



After the woolen mill burned down in 1871 and after



611 MILL STREET DALLAS, OREGON




**BOB'S TIRE SERVICE** Recapping - Vulcanizing 711 WASHINGTON STREET PHONE MAyfair 3-3429 DALLAS, OREGON



came a ghost town.

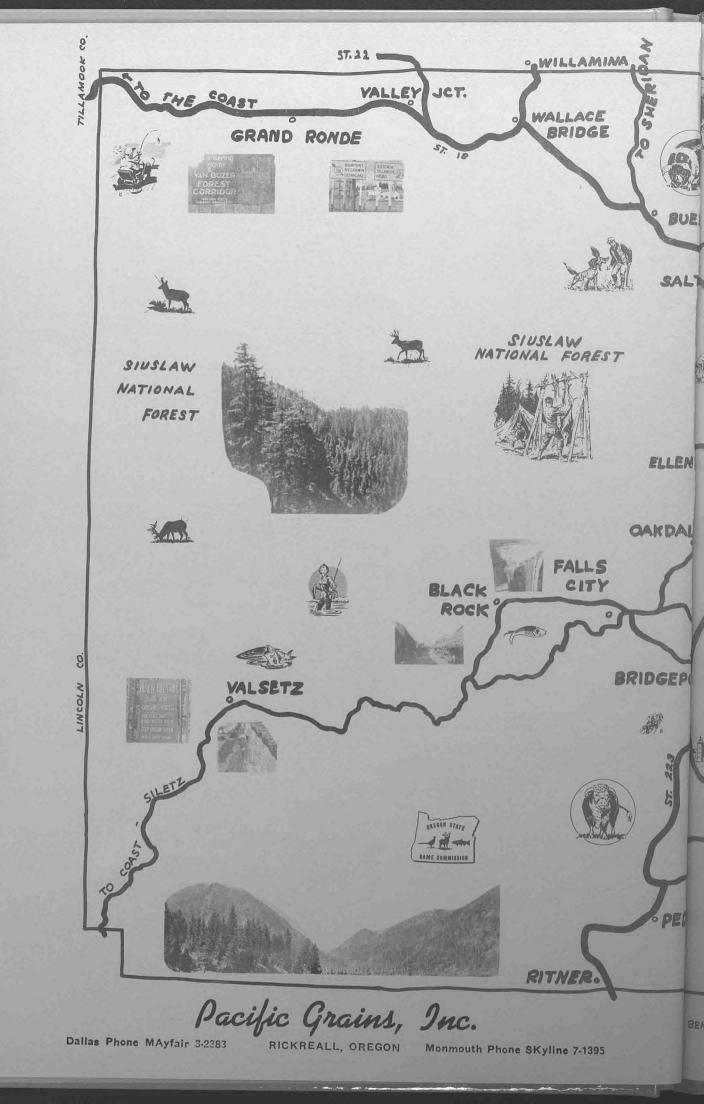
"BEN & DOLLY HELMS" **518 CHURCH STREET** DALLAS, OREGON

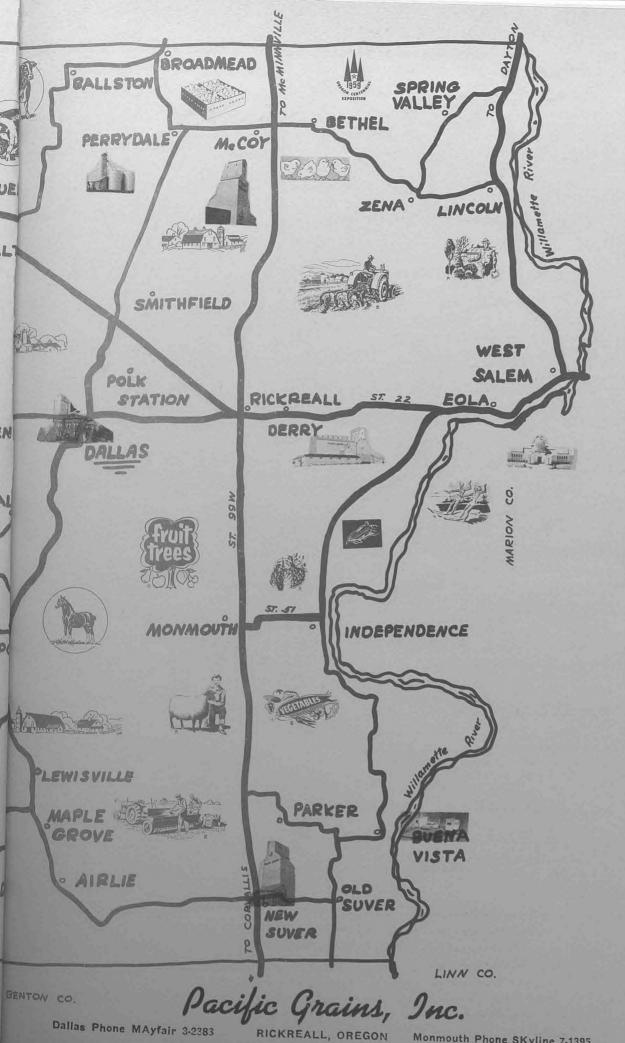


SJOLUND'S JEWELRY **412 MAIN STREET** PHONE MAyfair 3-3117 DALLAS, OREGON



"THE FASHIONETTE" Mrs. Ruth Esau, Owner **406 CHURCH STREET** PHONE MAyfair 3-3278 DALLAS, OREGON





Monmouth Phone SKyline 7-1395

# Richreall - "Swift Flowing Waters"



Early day view of "RICKREALL" 1890's

We are going to take you on a tour of Polk County, starting at the court house in Dallas. Driving east 4.8 miles you come to the old town of Rickreall. Rickreall is an Indian name and it means swift flowing waters. It was originally a camping ground for Indians. Rickreall used to be called Dixiex and was a natural crossing across the river when there were no bridges.

John E. Lyle arrived here in 1845 from Illinois and opened a school in the home of Nathaniel Ford. Ford is the maternal grandfather of Misses Mary, Edith and Aurelia Burch who still live in their 70 year home located on the right hand side of the road just before you come to highway 99 W. Their father was S. T. Ford.

Rickreall was a grain field in 1890 when the town plot was laid out. Ford took out a land claim on what is now the west side of Highway 99 and a Mr. Goff had a land claim on the east side.

The first store was built where the present Bar-B-Q Tavern is located today, northeast of the intersection. The store was later moved near the Burch home and was torn down in 1958.

A Mr. Dempsy built the first grain mills where the present skating rink is located today on the south side of the river. The rink is not in use today.




Rickreall Intersection, 1959



Early day flour mill, Rickreall, Oregon



RICKREALL BAR-B-Q TAVERN H. E. WILSON, Owner



The firm now ranks as one of the top Massey-Ferguson dealers in the Pacific Northwest.

### RICKREALL FARM SUPPLY

Phone Dallas MAyfair 3-2366
RICKREALL, OREGON

Now in its twelfth and most successful year, Rickreall Farm Supply, Inc., was founded on the principles of farmers joining together. Originally known as the O. G. W. Farm Supply in 1947, the business was purchased by 72 farmers in 1954 and its name changed at that time. Showing a steady growth year by year, 1958's gross business was in excess of half a million dollars.



The large used equipment lot is directly opposite the building, to give easy access to the large display of reconditioned machines.



Construction log dam on the Rickreall Creek in the early days about 1890-1900




Distributor
Flying 'A' Products


RICKREALL, OREGON

Derry Station is about a mile and a half east of Rickreall. It is located on the Southern Pacific Railroad Line. James W. Nesmith gave the right of way for the railroad on condition that it would be called Derry, after Derry, New Hampshire where he and his family had lived. The railroad was built in about 1880 and was the first railroad to haul grain to the markets.

# Derry Station - Grain Capitol

Aerial photo of Derry Station, the railroad grain loading location, also the surrounding farming area





DERRY WAREHOUSE CO.

Rickreall, Oregon and Suver Station

GRAINS — SEEDS — FERTILIZERS
MALTING BARLEY

Phone Dallas, MAyfair 3-3012

# Eola - Formerly Named Cincinnati In 1851

Eola is 10½ miles east of Dallas and only four miles west of Salem. Eola is located on the Willamette River just before you come to Holman State Park. Many years ago this was a very thriving community with a post office, hotel, school, stores and other places of business. Eola used to be called Cincinnati since the site on the river resembled that of Cincinnati, Ohio. It had to be a very promising town for at one time Eola lost by only two votes of being the state capitol.

The post office was opened on June 5, 1851 and closed on May 23, 1856. As Salem began to grow, the then prosperous community began to decline and the name was changed from Cincinnati to Eola on May 23, 1856. The post office at Eola closed on March 19 1901. The name Eola comes from the Aeolus, meaning Greek God of the Winds. The only place of business located on the old site of Eola is the Eola Inn.

Oregon's greatest industry is lumbering and timber operations, which yealds six to eight million feet of saw timber annually. Down the rivers come logs usually rafted and moved by tugboats as shown in this photo on the Willamette River on their way to the mill.



EOLA CONCRETE TILE & PRODUCTS CO.
5160 Dallas Highway West Salem, Oregon
Complete Line of Concrete Products
Drain Tile, Irrigation Pipe, Culvert Pipe, Well Curbing, Sewer Pipe, Septic Tanks
Concrete Pipe from 4" to 48"



**EOLA ACRES FLORIST** 

4785 Dallas Road

Phone EMpire 4-2266


SALEM, OREGON

"Flowers for All and Every Occasion"




show

Cou



## West Salem - Growing With Polk County

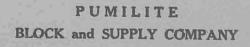
Aerial view of West Salem, Oregon, showing the Willamette River, which is the eastern boundary line of Polk County.



West Salem is just thirteen miles east of Dallas and is located on the west side of the Willamette River. At one time West Salem was Polk County's youngest town. In 1948 the Kingwood Heights District was annexed to Salem and West Salem in 1949.

C. A. Robertson probably did more than any other man to develop West Salem. He purchased the present Kingwood Park addition and the surrounding heights in 1908 and immediately began to plat it for homesites. He purchased 100 acres from Charles Ruge and 30 acres from the Brannon family. He has also developed Kingwood Heights, Kingwood Vista, Cascade Terrace, comprising in all about 300 acres.

"Building With Oregon"



"A Salute to the Past, Anticipation for the Future"

Serving the Masonry, lath and plaster and the building specialty trades

1690 Dallas Road EMpire 2-2445 WEST SALEM, OREGON





# We're proud to be a part of POLK COUNTY!

Congratulations, Polk County, on your aggressive participation in Oregon's great Centennial. As a home-owned, statewide bank, U. S. National shares your determination to make this 100th anniversary an occasion to remember. U. S. National, with branches in both Monmouth and West Salem, is proud to be so well represented in a county that goes "all out" for its state's most important birthday.



THE UNITED STATES NATIONAL BANK OF PORTLAND . Member Federal Deposit Insurance Corporation

### The West Salem Story

The section, however, of the city lying to the other side of Gerth Avenue had been purchased and subdivided into the West Salem addition in about 1890. In 1911 Robertson brought the P. G. E. service to West Salem. He also built a water system for the eleven homes in the district at that time.

Mr. Spitzbart opened a grocery store and in 1912 Walter Gerth moved from Lincoln to open a grocery store in West Salem.

In 1920 the population of West Salem was only 204 but after the Center Street bridge and the Union Street bridge were constructed West Salem began to grow very rapidly and expects to have a population of 5,-000 by 1950.

The first bridge across the Willamette River was the Center Street bridge, which opened to traffic December 7, 1886. It was washed away in a flood on February 3, 1890, but was rebuilt.


The present Marion Street bridge was opened December 14, 1952 and the rebuilding of the Center Street bridge for one-way traffic was completed September 23, 1953.


The Westgate Shopping Center is a good indication of the growth taking place in West Salem. The fact that West Salem is so close to the business center of Salem itself plus the fact that there are no cross street or traffic stops has helped West Salem to progress so rapidly. George L. Frazure was the first mayor of West Salem. In 1936 the city business was moved from the old city hall to the new building on Edgewater Street.

Bruce Cunningham built the first cannery which today is famous for its Blue Lake Beans. Later the cannery was purchased by Grover Hillman who then sold it to the Blue Lake Packers. The old building burned in 1945 but was rebuilt and today it has developed into one of the biggest packing companies in the northwest.

Today there is another cannery in West Salem, the Oregon Fruit Products Co., organized by Max Gehlhar. There are many other industries in West Salem that are helping it to continue to progress rapidly.

#### Congratulations to Polk County









MACHINERY

7th and MURLARK STS. PHONE EMpire 4-2213 SALEM, OREGON

"Everything in used sawmill and machine tools"



#### THE HUB

"Recreation Center of West Salem"

610 EDGEWATER STREET "Pete" Case "Claude" Case



## Lincoln - The Grain Part of 1870 - 80

Lincoln is located six miles north of West Salem on the Wallace Road. Andrew J. Doak took out a Donation Land Claim in 1850. Doak started a ferry across the river in 1852 and the town was first known as Doak's Ferry.

In 1860 or '61 Doak sold his ferry to J. D. Walling, grandfather of Tracy Walling, a resident of Lincoln for 60 years, now living in Salem.

A post office was established at Lincoln on May 31, 1867 and it was probably at this time that the name was changed from Doak's Ferry to Lincoln. The post office closed on May 19, 1901.

In 1869 Lewis Abrams located in Lincoln. After the death of J. D. Walling in 1870 Abrams became sole owner of the store.



Abrams developed his holdings until he owned the warehouses, docks, ferry and stores. In the 1870's and until the mid 1880's the docks at Lincoln handled more grain than any other river port except Portland.

Sixty-five years ago Lincoln also had a flour mill, saw-mill and a beehive factory. J. E. Whitten owned the flour and sawmill.

Lincoln began to decline in the 1880's due to the construction of the west side railroad since farmers found it more advantageous to ship by railroad than by boat. Tracy Walling made the last regular ferry run in 1898. In 1914 a fire destroyed all the docks and warehouses in Lincoln. Today there is one store in Lincoln, nine houses and a population of thirty people.

**COMPLIMENTS OF** 

## EDGEWATER SHOPPING CENTER

**EDGEWATER AVENUE** 

WEST SALEM, OREGON



995 Edgewater Street Phone EMpire 3-4278



BILL'S TEXACO SERVICE

West Salem Hardware
"Everything in Hardware"



CLEANERS & DYERS Phone EMpire 3-8183



TWEEDIE OIL CO. 1174 Edgewater Street



1107 Edgewater Street West Salem, Oregon



Glenn's Barber Shop C. G. Scherich, Owner



General Auto Repairing Phone EMpire 3-9654



LORMAN'S DRESS SHOP



1525 Edgewater Street N.W. Phone EMpire 2-4031


AND THE WORLD ST. VENEZAN

#### Spring Valley - 1852-1959

Spring Valley is located three miles north of Lincoln between the Eola hills and the Willamette River. Spring Valley Creek runs through the valley. A post office was opened March 5, 1852 with Sanford Watson as postmaster. Solomon Allen became postmaster on November 30, 1854. Both men had the post office in their homes. It closed aw. September 1, 1855.



Valfontis was a pioneer post office established on September 29, 1854. Andrew J. Doak was the first postmaster. C. C. Walker became postmaster June 12, 1855. Both men had land claims close to Lincoln and it is believed that the post office of Valfontis was located in this vicinity. It was closed in August of 1865.



Spring blossoms, trees and hillsides add color to the countryside in Polk County, a region well known for its great diversity of products.



#### Zena - A Century of Service 1858-1959

Zena is three miles southwest of the Spring Valley Community Center and about three miles west of Lincoln. At the highth of Zena's glory in the 1880's and 1890's there was a church, Hunt's Blacksmith Shop, parsonage, Shepard's Store, post office, grange hall, grist mill, a cabin, a cottage and a horse and buggy shed. The shed could accommodate a dozen "rigs." The first school house was by the creek about one mile east of the church.



Photo of the historic Spring Valley Church, at Zena which was dedicated in June 1858. This church was built by the Cumberland Presbyterian Organization.

Originally Zena was called Spring Val. Received a ley due to many springs in the valley The name was changed to Zena when Daniel J. Cooper and his brother built a store there and established a post office in 1866. They named the village from the last syllables of their wives' names, who were sisters. Arvazena and Melzena Stillman, Arvazena married Daniel and Melzena married Jacob Cooper. Today the church is called the Spring Valley Church and still stands without alterations.



**EVERYTHING FOR** YOUR BUILDING NEEDS 495 Wallace Road **EMpire 3-8181** WEST SALEM, OREGON



"SAW EQUIPMENT IS OUR BUSINESS"

908 Edgewater EMpire 4-1541 WEST SALEM, OREGON



Fine Foods — Cocktail Lounge Open 10 a.m. to 2:30 p.m. 6 days a week—Closed Tuesday Gerald Cox, Owner Dallas-Independence Junction

Bethel is la eight miles means "Ho

Dr. Nathani Academy in vest of Dalla Burnett a new school

la January 10 a charter to t of Bethel Inst

land cl

HAMMER'S ST Groceries, Ge 2-1179

### Bethel - "House of God" 1852

Bethel is about four miles northeast of Zena and about a mile east of McCoy. Bethel is located in the Plum Valley eight miles north of Rickreall.

It was named Bethel which in Hebrew means "House of God." Rev. Glen O. Burnett named it after a Bethel Church in Missouri.

Dr. Nathaniel Hudson opened Bethel Academy in 1852. It was closed when Hudson moved to a new land claim west of Dallas in 1854. A year later G. O. Burnett and Amos Harvey started a new school and called it Bethel Institute.

In January 1856 the legislature granted a charter to the school under the name of Bethel Institute and in October 1860 it received a charter under the name



Bethel Grade School 1959

of Bethel College. Lack of funds forced the college to close in 1861.

The board of directors of Bethel College are still active and meet once a year. Mr. John Romig is president and Mrs. John Romig is secretary. The present grade school is located in the

exact spot of the old Bethel College. Today Bethel is a ghost town but at one time it was a very thriving community. The first store was built by Thomas S. Jeffries in about 1855. The post office was located towards the east over the hill. The school was a mile south. In 1857 William Kennedy opened a blacksmith shop and in 1860 the Richardson brothers opened a carpenter shop west of the store.

In 1864 Kelty and Hawley opened a store and in 1865 Elijah Hager and Joseph Hill opened a wagon shop.

Bethel began to decline when the rail road was being built between Portland and Corvallis in 1879. The merchants moved west a mile and the city of McCoy was born.



A familiar scene in the early pioneer days of Polk County, showing homesteaders clearing their donation land claims of timber. The logs were then hauled by oxen team over skid roads to rivers or streams on the way to lumber mills in the area.



HAMMER'S SERVICE STATION
Groceries, Gas, Repairing
EMpire 2-1179
Salem, Oregon



E O L A I N N
"At the Site of Early Eola"
4250 Dallas Road Salem, Oregon



"Furniture With a Flair"
1425 Edgewater Salem, Oregon







Grain warehouse at McCoy operated by Freeman & Son

Steam power tractor used in the 1800's for farming in Polk County areas.

General store and post office, the only remembrance of days gone bye.

#### McCoy - The Crossroads Hamlet

Traveling one mile directly west from Bethel and crossing highway 99 W, you will arrive in the ghost town of McCoy. McCoy is named after Isaac McCoy. The town was platted in August 1879 on property owned by Isaac McCoy. He gave the right-of-way for the rail road and wanted the station to be called McCoyville, but the railroad officials clipped off the last syllable. This was Villard's West Side narrow gauge railroad

In 1880 McCoy hoped for a great future, now that it was on the railroad line. At that time Bettman & Co., conducted the general store, George A. Cruse conducted the blacksmith, Kelly, Hawley & Fletcher Co. and J. K. Sears & Brothers were wheat merchants. Paul Kingston operated the hotel. C. H. Whitney opened the second general store. Dr. C. E. Worthington ran the drug store and practiced therapy.



JOE CARD'S SIGNAL SERVICE
Phone MAyfair 3-3598 Dallas Airport
DALLAS, OREGON
MENNIS OIL CAMPANY, Salem, Oregon
Signal Oil Products

In 1903 McCoy was still a busy community. Hill & Wing delt in grain, Merritts & Son ran the hotel, W. L. Strong was the blacksmith and A. R. Tozer ran the general store.

As late as 1915 McCoy had a population of 130, and had a grade and high school.

Today, time and circumstances have reduced McCoy to a crossroad hamlet with one general store and a meet fourth class post office. There are only 35 people and and 20 homes in the town today. The school has consolidated with Perrydale. Freeman & Son operate a large warehouse in McCoy. Mrs. Iva Nahouse operates the store, but does not own the store which belongs to the I.O.O.F Lodge of Plum Valley east of McCoy where a post office was established November 30, 1854 and closed August 13, 1863.



"Over half a Century of Service to Polk County"

Founded in Dallas in 1902

313 Main Street

Phone MAyfair 3-3236

DALLAS, OREGON





Warehouse and grain storage tanks of Elliott Feed & Seed Company



Railroad station of the 1800's still used as post office

#### Aerial view of Perrydale crossroads with a view of the surrounding farming areas of this region.

### Perrydale - "Uncle Billy" Perry 1878

Perrydale is two miles west of McCoy and nine miles north of Dallas on the road to Ballston and Sheridan.

John W. McGrew, in 1878, platted the town on the Townsend and Buttler property. The town had been platted when the narrow gauge railroad, a branch from Broadmead to Dallas, reached Perrydale in November 1878. The town was named for "Uncle Billy" Perry, early pioneer.

About June 1, 1869, Fred S. Smith opened a black-smith shop. P. C. Sears was the first school teacher in the one room school built in about 1871. Jacob C. Cooper established the first post office August 12, 1870. The same post office is used today and is located in the railroad station. Early pioneer names were McGarry, McKimsely, Eades, Comegys, Keyt, Jones, Durham, Howe, Zumwalt and Richardson.



POLK COUNTY OFFICE
400 Main Street DALLAS MAyfair 3-3217

MARION COUNTY OFFICE
285 State Street SALEM EMpire 3-9153

John W. McGrew started a store in 1871. E. C. Keyt, in 1872, purchased 320 acres and from then on continued to buy additional land until he became the highest taxpayer in the county.

A. J. Wise came to Perrydale in 1886 and started a mercantile business. The Wise & Keyt store was the largest in town. Wise and Keyt also started a weekly newspaper, beginning about 1893.


The Wise, Walling, McGrew, Keyt and Enoch Richardson families organized the Christian Church here in 1887.

Herbert J. Elliott and Mrs. L. A. W. Elliott came to Perrydale at the beginning of the century. Herbert J. Elliott was in the grain business as a grower, harvester, elevator operator, shipper and flour miller. He was a state senator from 1927 to 1935.



PERRYDALE HARDWARE & IMPLEMENT CO.
Tractors — Hardware — Implements

EVERYTHING FOR THE FARM PERRYDALE, OREGON



The dairy industry of Polk County is a very important segment of the agriculture industry in the county. The yearly gross dollar volume is over two million and dairy cattle number approximately 11,200 head, A large percentage of the industry is centered in and around the town of Ballston.

## Ballston - Center of Dairy Industry

Ballston is three miles west of Broadmead and twelve miles north of Dallas.

Ballston was founded in 1878 by Isaac Ball when the narrow gauge railroad was built across his Donation Land Claim. Mr. Ball and his family came to-Oregon in 1848 and he filed for a Donation Land Claim of 640 acres in 1850. Isaac Ball required in his deed that a station be located on his land. This was done and the station was named Ballston.

The town was platted and the first building was a warehouse, then a blacksmith shop and general store, with a drug store in the rear. Ballston had a wagon maker, a dress maker, a milliner, a shoe maker, a barber and carpenter.

A community church and school house were built. Ballston was growing. In 1896 the Woodmen of the World put up a two story building, the lower floor was used as a general store and upper floor was used as a hall. The building south of the present store was built in 1892 by J. R. Edwards with the main floor as a store and second floor as a hall for the Woodmen of the World. Today the Mennonite Church uses the building for Sunday School. The building across the road was built in about 1880 by Henry Grinolds as a black-smith shop and is still standing.

The home east of the blacksmith shop was formerly a general store and was built in about 1890. The former school, later a church, then a meeting place, located just southwest of the store was built in 1855 and is still standing. It was also used as a home at one time.

The population of Ballston today is about 170. There is a grade school and a large warehouse in the town

Cederic Clark operates the general grocery store and service station. His wife is postmistress. They live in the former hotel which was built in 1880.



BALLSTON GENERAL GROCERY Mr. and Mrs. Cederic Clark, Owners



Ballston School





TRY
CURLEY'S DAIRY PRODUCTS
Phone EMpire 2-2403 Salem, Ore.

## Broadmead - Turkey Farming Area

The ghost town of Broadmead is three miles north of Perrydale and three miles east of Ballston. Broadmead is an Anglo-Saxon word meaning meadow and therefore Broadmead means a broad meadow.

The post office was established in Broadmead January 8, 1915 with William H. Morris as postmaster. The

postoffice was closed September 4, 1942.

Walker, Camp and Wilson have a turkey hatchery at Broadmead. They ship turkeys all over the United States. There are 40,000 turkeys in the county, many are raised at McCoy and Bethel.



The poultry industry of Polk County, chickens and turkeys numbering 130,000, produce an annual income of \$650,000.00





Former General Store and Post Office

#### Salt Creek - Established 1852



Salt Creek Baptist Church Founded in 1896



SALT CREEK GROCERY
& SERVICE
C. H. Jones, Owner


Salt Creek is located seven miles northeast of Dallas on the old Coast Highway. Salt Creek, which flows through this early pioneer community derived its name from the salt licks which were found along the banks of the creek. The Applegates, Jesse, Linsay and Charles located near Salt Creek.

On July 6, 1852, James B. Riggs, established the first post office here. It was closed August 12, 1904.

The history of the Salt Creek Baptist Church started in November 1895 when Rev. Gustav Schunke, a state missionary extended his work to Salt Creek and Polk Station. The present church was built in 1928. Today there is a new Richfield Service Station and grocery on the new highway.



Berries-product of the area



PEPSI-COLA BOTTLING CO.
3333 Silverton Road
SALEM, OREGON

#### Buell - "Elias Buell" - 1847

Buell is located 12 miles northwest of Dallas on the highway to the coast.

Buell was named after Elias Buell who was born in Benton, New York in 1797. He came to Oregon in 1847 and took out a Donation Land Claim on Mill Creek. In the fall of 1848 he walked to California to mine on the American River and the following spring returned with \$2,000 the result of his mining.

He then built a sawmill and grist mill. Both the saw-mill and the grist mill were of great value to the early settlers. He lived on the Donation Land Claim until his death on November 14, 1871.

General Sheridan quartered his cavalry at Buell one summer when he and General Grant patrolled this district. The first store at Buell was built on the west bank of Mill Creek near the present bridge. It was operated by "Chitum" Ridgeway. People called his "Chitum" because he was always peeling chitum bark.

The second Buell store was built by Mr. Fletcher in about 1900. The old store buildings are still standing just across the road from the present Buell store. Mr. Fletcher established the first post office in March 1900

The third and present grocery store and service station was built by Joseph Supry who is still living at Buell at the age of ninty-four. He was postmaster for 18 years until it was closed September 25, 1943.



Swimming in Mill Creek at Buell Park

The seven acre Buell Park, located on Mill Creek is a very popular park today and people come from all over the county to enjoy the wonderful facilities of the park. The park has a very fine swimming hole, picnic tables, fire places, playground equipment and parking facilities.



Buell Grange members building benches during park remodeling project.

In the "Thirties" the W. P. A. built bath houses, restrooms, cleared brush, planted shrubs, but since no one took care of the park it became a shramble. The Buel Grange made it their project to restore the park and won second place in a national contest.



515 Court Street MAyfair 3-3206 DALLAS, OREGON



This Community Chapel was built by the pioneers of Buell in 1856, with lumber sawed and donated by Elias Buell.



Located at Valley Junction Margaret and Ernie Fisher

## Valley Junction "Gateway to the Coast"

Valley Junction is 20 miles west of Dallas. It is an important junction, the road to the right will take you to Tillamook and other coast towns. The road to the left will take you to the "Twenty Miracle Miles" and the seaport of Newport.

Valley Junction has never had a post office and has never been incorporated into a town. It has a very modern restaurant, "Gillespies," a bus depot located in Wimpy's Cafe.



"Fort Yamhill" blockhouse 1856



For Fine Food, Stop at GILLESPIE'S Highway 18 and 22 at Valley Junction Specializing in Steak and Chicken



Plaque near original site of "Fort Yamhill"


#### **OREGON HISTORY**

THIS BUILDING WAS A MILITARY BLOCK-HOUSE BUILT AT THE GRAND RONDE AGEN CY BY WILLAMETTE VALLEY SETTLERS

S. TROOPS WERE SENT TO THE STATION
E SAME YEAR AND IT WAS NAMED
ORT YAMHILL".
HONG THE FAMOUS ARMY OFFICERS
ATIONED AT THIS FORT WERE SHERIDAN.

HEELER, A. J. SMITH, D. A. RUSSELL

#### Grand Ronde - "Indian Reservation"



**GRAND RONDE** SHOPPING CENTER Open 7 day a week GRASSER BROS. Owners

Grand Ronde is 22 miles west of Dallas and is the last town until you cross the Coast Range and arrive at the coast towns. The Grand Ronde Indian Reservation is located on the Donation Land Claim of A. D. Babcock who sold it to the government. The boundary line between Polk and Yamhill counties was established by William Wright, surveyor in 1892. The line ran north of the old fort, which was in Polk County. The Indian agency was in Yamhill County, three miles west of the fort.

Fort Hill at Grand Ronde looks somewhat like an inverted cup. The sides are very steep and now are covered with trees. On the top of the hill stood the fort, and blockhouse for the soldiers

It was here between the years 1853 and 1861, that Phil Sheridan was stationed here. General U. S. Grant came from Vancouver to visit this fort and Fort Hoskins where Col. Cornelius Gilliam was in command.



Aerial view of Independence, Oregon looking east across the Willamette River, showing farm lands and beautiful tree covered foothills.

#### ENTERING INDEPENDENCE POPULATION 2050 Drive carefully





### Independence, Oregon - 1850 - 1959

Pioneer Wagon Train, 1959

"OREGON OR BUST" 1959 wagon train leaving Independence, Missouri on 2,000 mile trek to Independence, Oregon On April 19 the Oregon Centennial Wagon Train, consisting of seven mule and horse drawn covered wagons, left Independence Missouri on a scheduled 2,000 mile journey over the Old Oregon Trail of the 1840's

The wagon train is scheduled to arrive at Independence, Oregon on August 15, 1959.

The wagon train shall cover about 20 miles a day in the four month journey. Independence, Missouri was the starting place of a great many wagon trains in the 1840's.



FIRST NATIONAL BANK Independence, Oregon Home Owned and Managed Since 1889



M & F STORE
Complete Shopping Center
8 a.m. to 8 p.m. Week Days
INDEPENDENCE, OREGON



INDEPENDENCE HARDWARE
Dutch Boy Paints
270 Main Street Phone 176W
INDEPENDENCE, OREGON

### History of Independence

Independence is 11 miles southwest of Dallas and is located on the Willamette River. Mrs. Thomas Burbank suggested the name of Independence. E. A. Thorp who came from Independence, Missouri, platted North Independence in 1850.

In 1847, however, Henry Hill came to Oregon and took out a Donation Land Claim one mile square just south of what is Ash Street today. In 1867 he platted out a townsite of about 40 acres and called it Henry Hill's Town of Independence. Officially Independence began on October 13, 1874 when the town was incorporated. But only the Henry Hill's Town was included and Thorp's North Independence was not included.

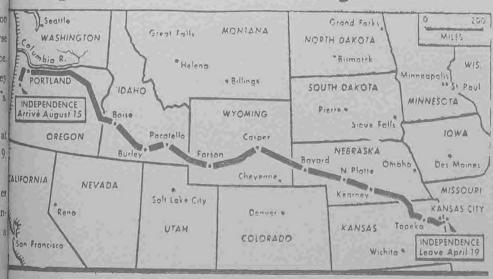
On October 17, 1878 a second charter was voted on and specified special duties to be performed so that practically all records of the town date back to 1878. However E. A. Thorp's Independence and Henry Hill's Independence were both incorporated into a city by the state legislature on February 26, 1885.

Independence tried to change the county seat from Dallas to Independence but was defeated by the legislature in March. The location of the new court house was a strong issue for a long time but things quieted down after the big flood of 1890. The flood washed away the wooden bridge to North Independence ferry boat, Prescott and Veness mill and several warehouses.

The first school in Independence was held in a log cabin in about 1852 or 1853 and was taught by Mrs. Thomas Burbank. The first public school was opened on February 9, 1891. A high school was opened in 1891 for a two-year course and it was not until 1910 that the high school had a four-year course.

## Wagon Train From Missouri to Oregon

#### Map Traces Route of Wagon Train



Map shows the Oregon Centennial wagon train route of 1959 along the Old Oregon Trail of the 1840's.



VALLEY CONCRETE COMPANY
Independence, Oregon
CENTRAL PAVING COMPANY
Dallas, Oregon

We Specialize in Ready Mixed Concrete—Free Estimates

ALL ORDERS PHONE MA 3-4141



OTHER MILLS OWNED:
MOUNT HOOD LUMBER CO.
MAUPIN, OREGON

MOUNT CANARY LUMBER WESTLAKE, OREGON

MEMBER



#### Buena Vista - River Port of 1850



General Store Buena Vista, Independence



100th graduating class Buena Vista 1859-1959



Buena Vista ferry in operation since 1851 across Willamette

Buena Vista is located on the Willamette River just seven miles south of Independence. In 1847 Reason B. Hall stopped here and named the town Buena Vista (good view) recalling his relatives who fought in the famous Battle of Buena Vista in Mexico in 1847.

Vanderpool helped Hall plat the town with 35 lots in 1851. Soon there was a warehouse, general store, hotel, wagon shop, blacksmith shop, drug store, two doctors, cobble shop, saloon, grist mill and sawmill. The town was growing.

In 1851 Hall obtained a license to operate a ferry across the river. The ferry is still operated today but is made of steel and run by electricity.

In 1865 Hall donated 36 lots along the river to Freeman Smith, a potter. Smith's pottery was the first of its kind in Oregon and was the town's greatest industry for 20 years.

In the days of the river boats Buena Vista did a great deal of commerce and had two warehouses that could hold 100,000 bushels of grain or hops.



Hart Motor Company

#### Compliments of Independence Shopping Area



Main Street, 'Good Old Days' Independence, Oregon



Pearsall's Shoes



Hedge's Hardware



Webb's Pharmacy



Oberson Grocery



Independence Electric



Pfaff Insurance



His Shop, Men's Wear



Jack's Bakery



Darlene Dress Shop

## Old & New Suver - 1845 Parker - 1852

New Suver or what some people call "The Crossroads" is located seven miles south of Monmouth. Old Suver is one mile east of New Suver.

Suver was named after an early pioneer by the name of Joseph W. Suver. He took up a Donation Land Claim at the present site of Old Suver in 1845.

Today the Southern Pacific railroad runs throuh Old Suver and there are two large grain elevators, an old school, and seven or eight houses.

At New Suver there is a service station and grocery store, another service station, a garage and a motel. There are only twelve people in Old and New Suver.




Parker is about two miles west of Buena Vista and about two miles southeast of Helmick State Park. Parker was named after a pioneer land owner by the name of 'Lon' Parker. Eli W. Foster established the first post office May 25, 1852. It was finally closed in 1927. Today it's a ghost town with three families there



I. G. A. FOOD MARKET 184 Main Street Independence, Oregon



OAK POINT SERVICE & GROCERY Independence, Oregon




Mill and Log Pond at Inply Corporation, Plywood Manufacturers, Independence, Oregon

### Holt Equipment, Inc., Independence, Oregon



Aerial view of Holt Equipment, Inc., buildings and yard on highway entering Independence, Oregon



1 & 2 Ton Capacity Also Tractor Mount



STRAIGHT-ANGLE TILT STRAIGHT





ENTERING
MONMOUTH
POPULATION 2282
Drive carefully



Aerial view of Monmouth, Oregon showing some of the residential area and also part of the college campus which is the center of city activity.

#### Monmouth - The College Town

Monmouth is seven miles southeast of Dallas. The history of Monmouth is the history of the Oregon College of Education. The settlers who founded Monmouth came from Monmouth, Illinois with the intention of establishing a church and theological school.

On April 13, 1852 a wagon train of seven families left Monmouth, Illinois. They arrived in Oregon in August and spent the winter at Crowley which was a railroad station four miles north of Rickreall.

The settlers decided to locate on the present site of Monmouth and in 1854 their plans for a university town were fulfilled. The families donated 640 acres for a townsite which was platted in 1855. The university was to be financed from the sale of town lots the set of the s

In 1856 J. Butler, Sr. moved from Eola and built the war first store. By 1859 there were three dry good stores drug store, grocery store, harness shop, two black smith and two wagon maker shops, a copper shop and post office.



Monmouth, Oregon in the 1890's showing train leaving on trip to Independence, Oregon.



HIGHWAY SUPER MARKET 173 South Pacific MONMOUTH, OREGON




CRIDER'S DEPARTMENT STORE
Dry Goods, Variety and Groceries
MONMOUTH, OREGON

The I and M Railroad, 1890's. A grow of citizens built a railroad connecting Monmouth and Independence in the 1890's The rolling stock consisted of steam engine, one coach and flat car. Six round trips were made daily, the fare, five cents. The line attained prosperity in the early 90's extending the line to Airlie and Dallas, Oregon. The coming of automobiles and hard surfaced roads finally put an end to the railroad.



THE TAYLORS
Drugs—Groceries
MONMOUTH, OREGON



Aerial view of college campus which occupies an area of approximately 50 acres. Shown here are the main college buildings, recreation fields and the historic fir grove planted by early pioneers.

### Oregon College of Education - 1856-1959

In 1856 the settlers built a one-room wooden school house in the block where the Christian Church now stands. School opened on November 19, 1856 with 35 or 45 students. Judge Cowls of McMinnville was the first teacher. On December 8, 1865 Bethel College was united with Monmouth University and was called Christian College.

Thomas F. Campbell came to the college from Montana and became its president in 1869. He put new life into the school and raised money for the construction of Campbell Hall in 1871-1872.

In 1882, due to the difficulty of obtaining funds to operate the college, it was given to the state and became Oregon State Normal School. The state withdrew support in 1909. A vote of the people in 1911 reestablished the school as Oregon Normal School. In 1939 the college became Oregon College of Education.



Campbell Hall at O.C.E. was built in 1871 and is the center of student academic life today.


Since 1882 the school at Monmouth has had as its principal function the education and training of teachers for elementary and junior high schools. There is also a program leading to the bachelor of science, bachelor of arts, master of science degrees in both elementary and secondary education; a program leading to a bachelor of science or bachelor of arts degree in general studies; and a program of pre-professional work leading to a professional program at another campus.

The college is located within easy reach of the primary urban and natural recreational centers of Oregon. The 50 acre campus includes a modern library, science and administration building, new music building, Campbell Hall with an auditorium, a health and physical education building with a new swimming pool. A new combination student union and dining room will be built soon. The cnrollment for the year '58-'59 was 969.



The modern library (1951) on the college campus contains about 45,000 volumes of books,

Compliments of Oregon College of Education, Monmouth, Oregon



#### Airlie, Oregon

Airlie was the southern terminal of the narrow gauge railroad. Airlie is 12 miles south of Dallas. The farmers of the Willamette Valley in 1877 formed the Dayton, Sheridan & Grand Ronde Railroad, as a faster means of getting their products to market. At the end of the year, after laying twenty miles of track, the company went into receivorship. A group of Scotish investors took over the line and it was extended from Dallas to Airlie. The town of Airlie was named after the president of the company, The Earl of Airlie of Scotland. The name at this time was changed to Willamette Valley Railroad, but the line was never a financial success.



This photo of the John Hughes' homestead is typical of pioneer settlers throughout Polk County in 1800's.



Monmouth Cooperative Warehouse
Poultry and Dairy Feeds
Grain Storage Custom Grinding
120 W. Main Monmouth, Oregon

#### MAPLE GROVE, OREGON

May be Grove today is merely a high-way intersection almost two miles north of Airlie and eleven miles south of Dallas. It is located on the Luckiamute River, After Lewisville was established Thomas Williams opened a blacksmith shop, later a store was opened and a post office on July 27, 1903 but it was closed January 19, 1904. William Bristow was the postmaster. It is a ghost town today.



Monmouth Brick and Tile Company Ron Zimmerdahl, Owner Free Estimates on Farm Drainage SKyline 7-1412 Monmouth, Oregon

#### Lewisville - 1845 - 1959



Lewisville School built in 1908 used until 1929



Pioneer Church Building built in 1891



Building known as the "School House" 1855

Lewisville is located ten miles south of Dallas. It was named after David Lewis who had taken a Donation Land Claim here in 1845. On June 28, 1866 he sold five acres to Abram Wing for a townsite. Wing sold to Moses Apel who opened a store. Abe and Hary Wing opened a second store and established the first post office. Marsh Merwin opened a harness shop, T. Buffington, a butcher shop, W. D. Lewis, blacksmith shop and a Mr. Stover opened a shoemaker's shop.

In 1870 John A. Lindeman started a copper shop and made barrels, tubs, kegs and wooden churns. On April 5, 1873 he sold an acre to Dr. T. V. B. Embree, who established a drug store and became the town's first doctor. A Dr. Hill was the second doctor to come to town.

Lewisville today has two church buildings, the oldest on the Raymond Yung property and the other built in 1891 on the B. F. Smith farm.

#### MONMOUTH SHOPPING AREA





Main Street, Monmouth, Oregon



















#### Ritner - 1845



Pedee is twelve miles south of Dallas. The first settler here was Colonel Cornelius Gilliam. He came with his family across the plains by covered wagon in 1843 and in 1844 took up a Donation Land Claim at Pedee. The Gilliam family had come from the south and Pedee was named after the Pee Dee River in South Carolina. Colonel Gilliam was killed in the Indian War of 1848 and buried at Dallas, Oregon.

Pedee used to be a travel point for gold hunters bound for California during the gold rush days and also for soldiers traveling to and from Fort Vancouver and Fort Hoskins. General Sheridan's house was moved by oxen from Fort Hoskins to Pedee and is still being used.

The land clearing by early settlers led to logging operations. The first mill was built on Pedee Creek in 1855. Lumbering has continued at Pedee to the present day.



The community of Ritner was named after Sebastian Bri Ritner, who was born in Switzerland. He took up a about 1845 and Cit members of the Ritner family are living there today. The covered bridge over Ritner Creek is the most pic turesque of Polk County's bridges. It is a landmark in much admired by those who draw, paint or photograph Landmark and the covered bridge over Ritner Creek is the most pic turesque of Polk County's bridges. It is a landmark in much admired by those who draw, paint or photograph Landmark in the covered bridge over Ritner Creek is the most pickness.



Log hauling in the woods of Polk County, early 1900



#### Bridgeport 1848





Syracuse 1885



Bridgeport Public School, 1959

Sunday drive in the 'Good Old Days'

Remodeled Syracuse Post Office, 1885

Bridgeport is located on the Little Luckiamute River about three miles east and down stream from Falls City and eight miles from Dallas. It was named after an old bridge that crossed the river.

In 1846 Wilson Lee took out a 648 acre Donation Land Claim here. Lee gave a 99 year lease on the land pon which the first school was built. In 1848 Adam Brown built and taught in the first school. There was also an Evangelical Church at Bridgeport with Guy Phelps as pastor. The first post office was established ere on June 1, 1854 with Samuel T. Scott as postmaster. It was at this time that the name was changed om Bridge Port to Bridgeport. The post office was closed on January 13, 1874.

he first flour mill at Bridgeport was built by Adam frown who hauled the grist mill from Oregon City. It as built on the place now owned by Carl Barnard. he mill-race was dug by Chinese from Grant Creek. he second house built by Adam Brown is still standng on the road between Bridgeport and Falls City. The present school is the fourth school.

Falls City was originally served from the post office at Syracuse which was located a mile east of Falls City. The post office was established in February 1885 on the Frank K. Hubbard farm who was the postmaster. He also had a store. Mail was received twice a week. The home used for the post office is still being used by the Paquette family.

In October 1889 the name was changed from Syracuse to Falls City and probably was moved to Falls City at that time.



View of business section of town in Polk County about 1850-'60.



DR. HAROLD D. PETERSON, DVM 214 Clay Street Dallas, Oregon

Ellendale Road

STEPPER'S CHEVRON STATION 528 Main Street Dallas, Oregon

Compliments of MARTEN'S GROCERY & AUTO REPAIR

Dallas, Oregon

HART NURSERY Rickreall, Oregon

DALLAS UPHOLSTERY—CHAS. DHABOLT 213 Donald St. Dallas, Oregon

> JOE'S TOP SHOP Dallas, Oregon

HENRY B. COLEMAN Mutual Investers Diversified Services, Inc. Dallas, Oregon AL DEMBOWSKI Dallas, Oregon

CAREY'S CANDY KITCHEN AND GROCERY lls City Highway, Falls City, Oregon

30 Years Continuous Operation Same Location and Family

#### Falls City - Luckiamute Falls - 1852



View of Luckiamute Falls looking upstream



Locomotive of the early 1900's used in timber areas of Falls City



View of Luckiamute Falls from top of falls

Falls City is located ten miles southwest of Dallas. As early as 1852, John Thorp built a grist mill by the falls. It operated successfully for many years but was finally moved to Rickreall where it would be more centrally located.

In 1889 a group of men platted the north side of the river while H. S. Montgomery, who owned the south side of the river, platted a townsite. To this day Falls City has a North Main Street and a South Main Street. Up until this time the locality was known as Luckiamute Falls. When the post office was moved from Syracuse to Falls City in July, 1891 the name was changed to Falls City.

John Montgomery started a mill and soon there were many other business enterprises. The Vick brothers built a creamery and stores were opened by George Griggs, John Carter, Fred Raymond, G. W. Sowers and W. L. Tooze, Sr.

A planing mill was built by a Mr. Watkins. At one time there were 15 small sawmills operating in the vicinity.

In 1901 Bryan and Lucas built a large mill and sold it in 1912 to Cobbs and Mitchell. Cobbs and Mitchell moved the mill to Valsetz in 1922.



Photo of early day home sites in the logging areas of Polk County



Oxen team dragging log on skid road on way to mill in the 1890's



FOOD LOCKERS
GROCERIES MEATS
FRESH PRODUCE

Russ and Ruth

PHONE SUnset 7-3601 FALLS CITY, OREGON





Falls City Grade School

View entering Falls City

## Black Rock - "Ghost Lumber Town"




Log hauling early 1900's in the Black Rock area.

The ghost town of Black Rock, located in the mountain area of the Coast Range. It is on the Luckiamute River about four miles west of Falls City. When Black Rock was in full operation after the turn of the century there were about 1,500 people living there. At one time this thriving town had three general stores, drug store, barber shop,

butcher shop, restaurant, saloon, train depot, post office and a two-room school house.

In 1911 Black Rock was surrounded by four logging companies. Great Western, Charles Spaulding, Dallas Lumber, and Falls City Lumber Company. After the Great Western moved out in 1913 Black Rock began to decline.



Trestle bridge over which logs were hauled, Black Rock, 1929.

The post office was opened November 17, 1906 with L. Gerlinger as the first postmaster. The post office used to be the center of attraction for hundreds of tourists since the post office desk was formed from a giant fir tree, eight and a half feet in diameter. The post office was closed on October 15, 1943 and Black Rock finally became a complete

ghost town.

Today, however, there are still logging operations at Black Rock and the few that live there live in long modern trailer houses instead of log cabins and bunk houses. The Wimer Logging Company is maintaining logging operations above Black Rock at the present time and a large percent of the logs are shipped by rail to the Willamette Valley Lumber Company.



Memorial at Black Rock.



wo-room school house at Black Rock, Oregon, built in 1915.



Inside view of Post Office, built around fir stump used as writing desk, 1906.



Railroad station at Black Rock in the boom days around 1914.

OTTO'S SHELL SERVICE Otto Baker, Owner FALLS CITY, OREGON

TOWN TAVERN Wm. J. Solich, Owner FALLS CITY, OREGON

FALLS CITY TAVERN Edna & Harry Hanson FALLS CITY, OREGON Valsetz - Valley of the Siletz River

Valsetz Lumber Company, Valsetz, Gregor

Valsetz is located 25 miles from Dallas and 15 miles west of Falls City on the other side of the Coast Range. The first white settlers were Andrew Porter and his wife Philista (Akey). They settled on a 160 acre timber claim in 1894. Mrs. Philista Porter's sister, Lucy Parish came to Valsetz in 1895, is 80 years old and lives at Gleneden Beach.

The town was originally named Sugar Loaf after the Sugar Loaf Mountain. John Wright on April 16, 1895 became the first postmaster. The Sugar Loaf post office was closed April 30, 1904.

Cobbs & Mitchel, a Cadillac, Michigan firm, came to the locality in about 1903 and purchased large timber holdings.

In 1910 a fire destroyed a large amount of timber owned by Cobbs & Mitchel around the Hoskin's area. In order to salvage what timber they could, a railroad was started in about 1912 from Independence to Hoskins and completed in 1916. It was extended to Valsetz in 1919 and the mill was completed at Valsetz in 1922. It was at this time that the name was changed from Sugar Loaf to Valsetz after the Valley & Siletz Railroad. The Valsetz post office opened November 6, 1920.



Aerial photo taken in 1955 of Valsetz Lumber mill and log pond also a partial section of town. Log pond covers about 720 acres

The production of timber turned Valsetz into a boom town until the depression of the 30's when the mill was closed. During the boom there was a general store, showhouse, post office, train depot, recreation hall, one-room hospital, dentist, barber shop, company dairy ranch and school house. The business section was destroyed by fire in 1936.

In 1945 Cobbs & Mitchll sold their holdings to Herbert Templeton of Portlnd, Oregon, The original mill was dismantled in 1958 and converted into a modern plywood mill.

#### Acknowledging the Centennial Book Committee . . .

The Polk County Centennial Book Committee, pictured at the right are: Mrs. Narlene Althaus, Mrs. Sharon Cochrane, Ted J. Primus, Bill Creighton, Father A. A. Rodakowski, Mrs. William Mack, Mrs. Florence Williams, Mrs. Jo Mc-Elroy.

This Committee worked five months in preparation for the publication of this book. Ted J. Primus, chairman, with the able assistance of Mrs. McElroy, Mrs. Althaus and Mrs. Cochrane, obtained all the sponsors of the foregoing pages.

Mrs. Mack obtained over 90 percent of the historical pictures and historical data in the Falls City area.




Mrs. Williams, secretary-treasurer, took care of all the correspondence and was responsible for all the book work.

\* A Rodakowski, pastor of the St. Philip's Catholic Church in Dallas, wrote the history and took all the pic-

by helping Ron Jensen print the book at Curry Print Shop in Dallas.



Aerial view looking northeast of Dallas, Oregon 1959 showing the residential area of the city and surrounding Polk County farm land.



Aerial view of business section, Dallas, Oregon 1959, including the historic Court House Square of Polk County.

**COMPLIMENTS OF** 

City of Dallas, Orer g, Oregon